

Core Team Meeting #2

January 21, 2022









Agenda

- Finalize stakeholder list
- Develop outreach plan for stakeholders
- Determine workshop dates and times
- Discuss past, present, future natural hazards
- Draft list of top 4 hazards in Tolland
- Review and update critical facilities
- Discuss key infrastructure, societal, environmental features in Town (if time)
- Next steps

Stakeholder Identification Business Cultural **Elected officials** leaders and institutions large employers Regional, State, Schools and Neighborhood and Federal universities groups agencies Nonprofit Watershed Neighboring organizations associations communities

Stakeholder Outreach Plan and Public Meetings

- How can we make stakeholder participation in workshops more likely and more meaningful?
 - Email invitation from Core Team
 - Interviews
 - Other method of contact/invitation
- Community survey?
- HMP requirement includes 2 public meetings
 - 1 public meeting = "public listening session" required by MVP
 - Other public meeting = ?

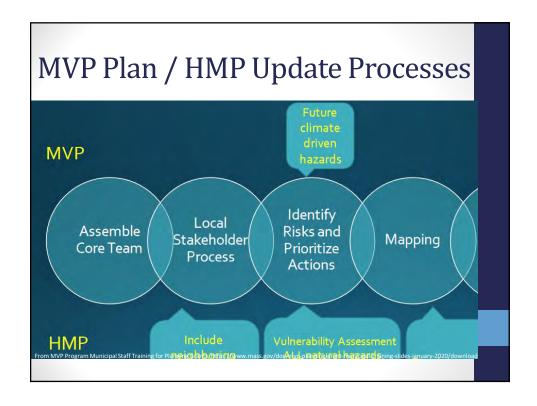
Workshop Schedule and Logistics

- In person or virtual
 - One day (6-8 hours)
 - Two half-days (4 hours each)
 - 3 virtual sessions (2 hours each)
- If in person, suitable location
- Date(s) and time(s) March/April timeframe

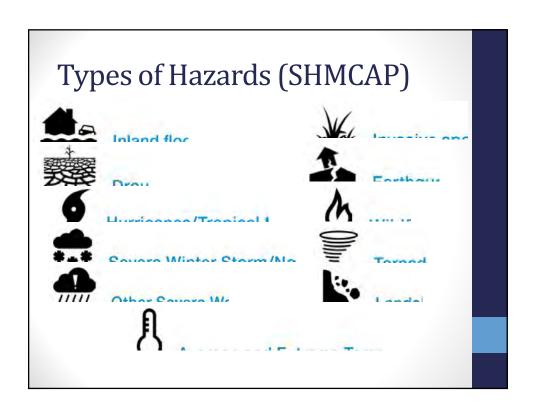


Town of Ludlow MVP/HMP Planning Grant

)								
Task Name	December	January	February	March	April	May	June	Next SFY
Ore Team Meetings	х	х	х			х		
Quarterly Reporting	х			x			х	
et up community email	х							
Community survey?	x	x						
nformation sharing events	x	х	х	х				
Data gathering and stakeholder interviews	x	x	x					
MVP CRB Workshop/s				х	х			
Draft Summary of Findings Report								
community Listening Session/s						х	x	
inalize Summary of Findings Report							x	
ubmit Final Materials to EEA							x	
Hazard Mitigation Plan Update								
Meetings to review draft updates	х	x		х	x		x	
ubmit to MEMA for submission to FEMA							x	
EMA Approval								х
ocal Adoption								х

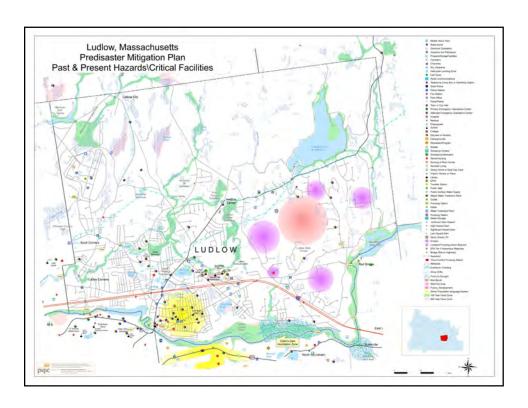






2016 HMP Top Hazards Vulnerability (1 highest) Dam Failure Medium Very Low Limited Moderate Limited Drought Large Earthquake Low Critical **Extreme Temperatures** Large Very High Limited Medium Limited Flood Low High Winds High Limited Large Large Hurricane / Tropical Storm High Critical Very High Critical Wildfires / Brushfires / Urban Fires Medium Low Limited Very High Critical Snow & Blizzard Critical Very High Large Thunderstorms Large Very High Limited Tornado Catastrophic Large Low





Infrastructure Assets

- Pole-based electrical and communication lines
- Town and state owned roads, evacuation routes
- Cul-de-sacs and dead end streets (single point of entry)
- Culverts
- Dams
- Sewer and drinking water lines and pumps

Societal Assets

- Aging population
- Assisted living facilities
- Neighborhood organizations
- Pet populations
- Town communication system
- Non-English speaking populations
- Populations for whom transportation may be a challenge
- Emergency shelters
- Libraries
- Cultural or historic assets with special needs during hazards

Environmental Assets

- Shade and street trees
- Waterbodies, watercourses, floodplains, and wetlands
- Open space and recreational resources
- Invasive species
- Unique or special natural features
- Drinking water aquifer

Data Needs

- Comprehensive Emergency Management Plan?
- Recent FEMA grants/projects?
- Development since previous HMP?

Next Steps

- Send community photos to etully@pvpc.org
- Review and update list of critical facilities
- Schedule next meeting 1st public meeting?
- Implement stakeholder outreach plan
- Capability assessment interviews?